

#### **India Meteorological Department**

#### (Ministry of Earth Sciences)

NATIONAL BULLETIN NO.: 14 (BOB/03/2023)

TIME OF ISSUE: 1900 HOURS IST DATED: 03.08.2023

FROM: INDIA METEOROLOGICAL DEPARTMENT (FAX NO. 24643965/24699216/24623220)

TO: CONTROL ROOM, NDM, MINISTRY OF HOME AFFAIRS (FAX.NO. 23093750)

**CONTROL ROOM NDMA (FAX.NO. 26701729)** 

**CABINET SECRETARIAT (FAX.NO.23012284, 23018638)** 

PS TO HON'BLE MINISTER FOR S & T AND EARTH SCIENCES (FAX NO.23316745)

SECRETARY, MOES (FAX NO. 24629777)

H.Q. (INTEGRATED DEFENCE STAFF AND CDS) (FAX NO. 23005137/23005147)

**DIRECTOR GENERAL, DOORDARSHAN (23385843)** 

**DIRECTOR GENERAL, AIR (23421105, 23421219)** 

**PIB MOES (FAX NO. 23389042)** 

**UNI (FAX NO. 23355841)** 

D.G. NATIONAL DISASTER RESPONSE FORCE (NDRF) (FAX NO. 26105912, 2436 3260)

**DIRECTOR, PUNCTUALITY, INDIAN RAILWAYS (FAX NO. 23388503)** 

CHIEF SECRETARY, MADHYA PRADESH (FAX NO. 0755-2441076)

CHIEF SECRETARY, UTTAR PRADESH (FAX NO. 0522-2289212)

CHIEF SECRETARY, CHHATTISGARH (FAX NO. 0771-2221206)

CHIEF SECRETARY, JHARKHAND (FAX NO. 0651-2400255)

CHIEF SECRETARY, ODISHA (FAX NO. 0674-2536660)

### Sub: Depression weakened into a Well Marked Low Pressure Area over north Chhattisgarh & neighbourhood

The Depression over north Chhattisgarh and neighbourhood remained practically stationary and weakened into a Well Marked Low Pressure Area over the same region at 1730 hours IST of today, the 03<sup>rd</sup> August, 2023.

It is likely to move slowly west-northwestwards towards northeast Madhya Pradesh and adjoining southeast Uttar Pradesh and further weaken into Low Pressure Area during next 24 hours.

#### Warnings:

#### (i) Rainfall warning:

**East Madhya Pradesh**: Light to moderate rainfall at most places with heavy to very heavy rainfall at a few places on 3<sup>rd</sup> & 4<sup>th</sup> and isolated extremely heavy rainfall on 3<sup>rd</sup> August. Heavy rainfall at isolated places is likely on 5<sup>th</sup> August.

**West Madhya Pradesh**: Light to moderate rainfall at most places with heavy to extremely heavy rainfall at isolated places on 3<sup>rd</sup> August. Heavy rainfall at isolated places is likely on 4<sup>th</sup> August.

**Chattisgarh:** Light to moderate rainfall at most places with isolated heavy to very heavy rainfall over north Chhattisgarh on 3<sup>rd</sup> and heavy rainfall at isolated places on 4<sup>th</sup> August.

**South Uttar Pradesh**: Light to moderate rainfall at most places with isolated heavy rainfall during 3<sup>rd</sup> to 6<sup>th</sup> August.

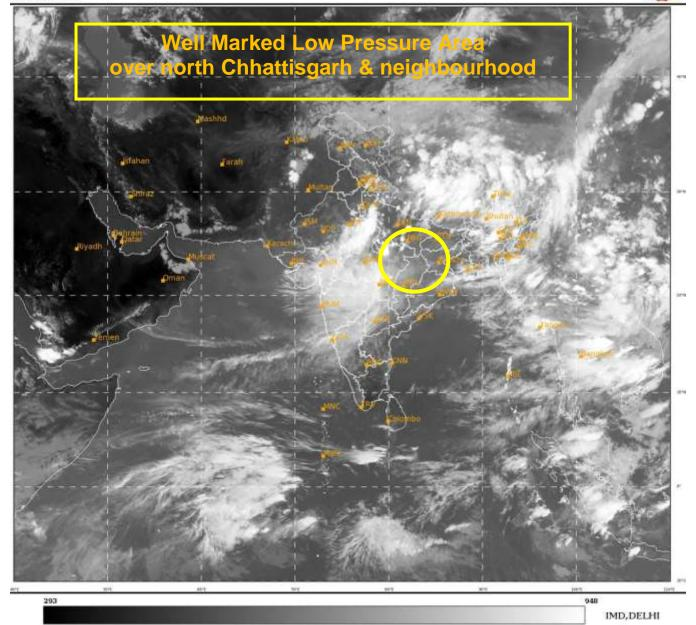
**Vidharbha**: Light to moderate rainfall at most places with isolated heavy rainfall on 3<sup>rd</sup> August.

This is the last bulletin in association with this system. However regular weather bulletins shall continue from the respective Meteorological Centres, Regional Meteorological Centres and National Weather Forecasting Centre (NWFC), New Delhi, India Meteorological Department in association with this system.

(Shobhit Katiyar) Scientist-D, RSMC, New Delhi

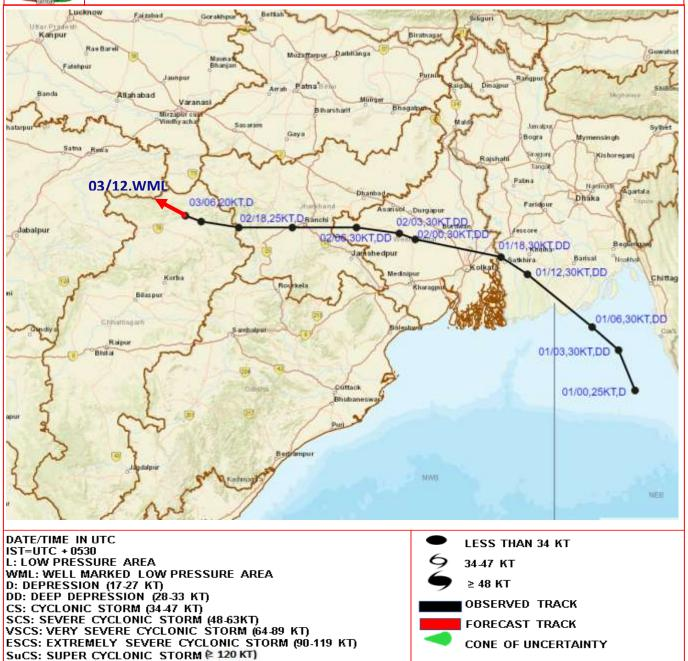
Copy to: CRS, Pune/ACWC Kolkata/Chennai/CWC Bhubaneswar/CWC Visakhapatnam/MO Port Blair



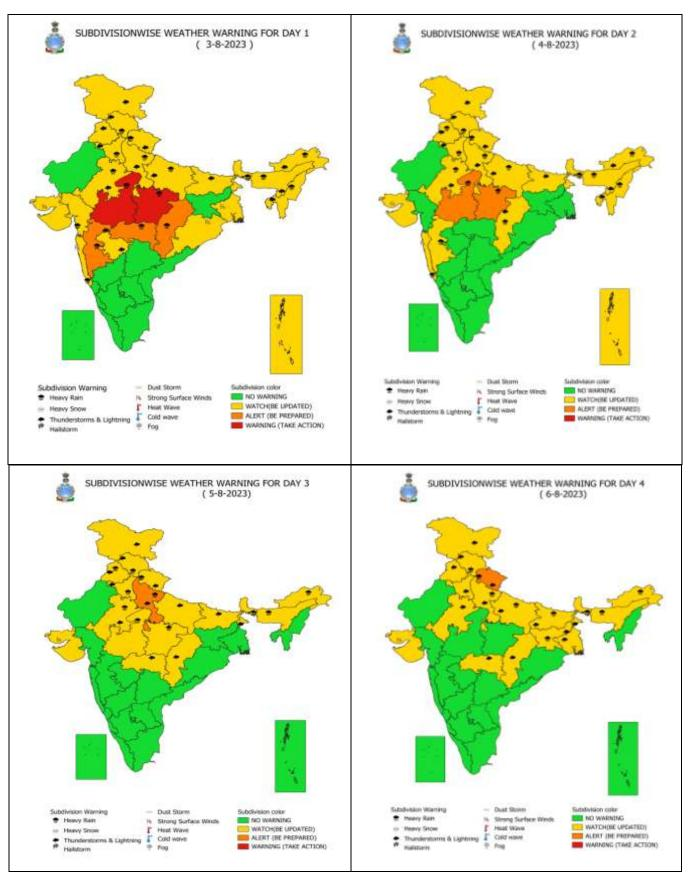




# OBSERVED TRACK OF DEEP DEPRESSION OVER NORTHEAST BAY OF BENGAL FOR THE PERIOD OF 01<sup>ST</sup> TO 03<sup>RD</sup> AUGUST 2023.



#### **Weather Warning Graphics**



#### WARNING

WARNING (TAKE ACTION)

ALERT ( BE PREPARED)

WATCH (BE UPDATED)

NO WARNING ( NO ACTION)

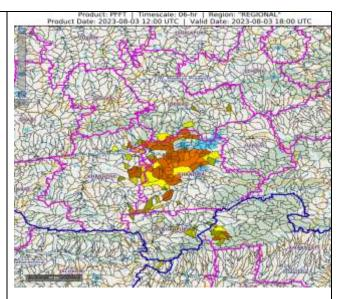
#### Flash Flood Guidance

### Persistent Flash Flood Threat (PFFT) till 2330 IST of 03-08-2023 :

Moderate flash flood threat likely over few watersheds & neighbourhoods of following Met Subdivisions during next 6 hours.

Vidarbha - Amaravati district. West Madhya Pradesh - Burhanpur, Dewas, Khandwa and Khargone districts.

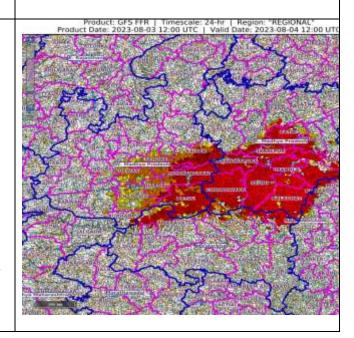
Surface runoff/ Inundation may occur at some fully saturated soils & low-lying areas over AoC as shown in map due to expected rainfall occurrence in next 6 hours.



## 24 hours Outlook for the Flash Flood Risk (FFR) till 1730 IST of 04-08-2023 :

Moderate flash flood risk likely over few watersheds &neighbourhoods of East and WestMadhya Pradesh adjoining VidarbhaMet Sub-divisions during next 24 hours.

Surface runoff/ Inundation may occur at some fully saturated soils & low-lying areas over AoC as shown in map due to expected rainfall occurrence in next 24 hours.



Flash Flood Threat	Flash Flood Risk
High Threat (Take Action)	High Risk (Take Action)
Moderate threat (Be Prepared)	Moderate Risk (Be Prepared)
Low Threat (Be Updated)	Low Risk (Be Updated)